Meeting Date: 12/17/24 Lease Number: 7680 Staff: M. Waldo

Staff Report 41

APPLICANT:

TDB Sacramento Delta Corporation

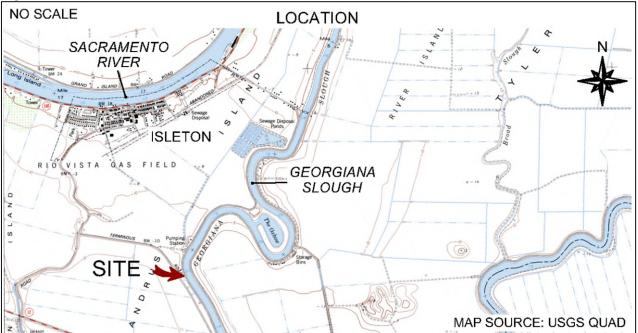
PROPOSED ACTION:

Issuance of a General Lease – Recreational and Protective Structure Use.

AREA, LAND TYPE, AND LOCATION:

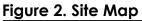
Sovereign land in Georgiana Slough, adjacent to 16853 Terminous Road, near Isleton, Sacramento County (as shown in Figure 1 below).

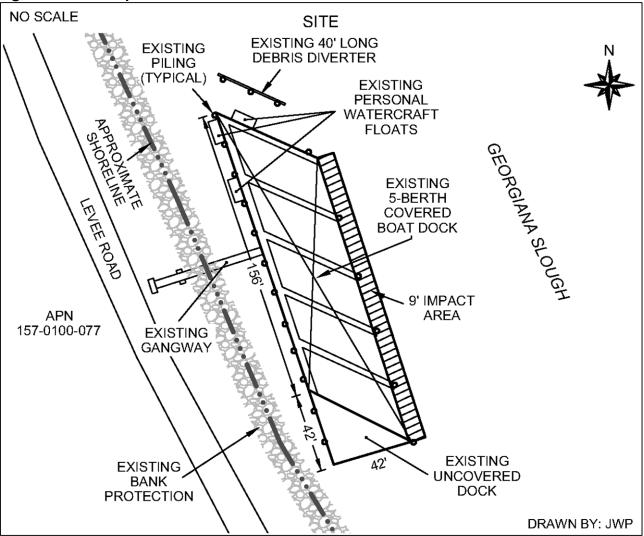
Figure 1. Location



AUTHORIZED USE:

Use of an existing covered boat dock, uncovered boat dock, three personal watercraft floats, debris diverter, gangway, and bank protection (as shown in Figure 2 below).





NOTE: This depiction of the lease premises is based on unverified information provided by the Applicant or other parties and is not a waiver or limitation of any State interest in the subject or any other property.

TERM:

10 years, beginning December 17, 2024.

CONSIDERATION:

\$1,716 per year, with annual Consumer Price Index adjustment; and \$2,137 in compensation for the unauthorized occupation of State land prior to December 17, 2024.

SPECIFIC LEASE PROVISIONS:

- Liability insurance in an amount no less than \$1,000,000 per occurrence.
- Lessee shall pay \$2,137 to Lessor within 60 days of the beginning date of the Lease for unauthorized occupation of state-owned land for the period prior to December 17, 2024.
- Lessee agrees the provisions of Section 3, Paragraph 11, shall also extend to the period of Lessee's unauthorized occupation of state-owned lands prior to December 17, 2024.

STAFF ANALYSIS AND RECOMMENDATION:

AUTHORITY:

Public Resources Code sections 6005, 6216, 6301, 6321, 6321.2, 6501.1, 6503, and 6503.5; California Code of Regulations, title 2, sections 2000 and 2003.

PUBLIC TRUST AND STATE'S BEST INTERESTS:

On June 21, 2013, the Commission authorized a General Lease – Recreational and Protective Structure Use to TDB Sacramento Delta Corporation for the use of an existing five-berth covered floating boat dock previously authorized by the Commission, and the use of an existing uncovered boat dock, three personal watercraft floats, debris diverter, gangway, and bank protection not previously authorized by the Commission (Item 22, June 21, 2013).

On April 19, 2018, the Commission authorized a Revision of Rent that modified the Lessee's annual rent from \$1,504 to \$1,555 per year (<u>Item 62, April 19, 2018</u>). The lease expired on May 1, 2023.

The Applicant is now applying for a General Lease – Recreational and Protective Structure Use for the use of the existing covered boat dock, uncovered boat dock, three personal watercraft floats, debris diverter, pilings, gangway, and bank protection. After expiration of the lease, the Applicant paid month-to-month holdover rent up through July 31, 2023. Staff is requesting compensation in the amount of \$2,137 for the unauthorized use of state land for the boat docks, appurtenant facilities, and bank protection through December 16, 2024 (the day before the issuance of the proposed lease).

The Applicant owns the uplands adjoining the lease premises. The subject facilities are located directly waterward of the upland property, and these facilities occupy a relatively small area of the slough. The boat docks and appurtenant facilities on the lease premises facilitate the docking and mooring of recreational boats. Recreational boating is water-dependent and is generally consistent with the common law Public Trust Doctrine. The California Legislature has identified private recreational boating facilities as an authorized use of Public Trust lands (Pub. Resources Code, § 6503.5).

The bank protection protects the upland property and maintains the integrity of Georgiana Slough, which will help protect the Public Trust resources for recreational and navigational use by the public. The facilities are located directly adjacent to the upland property and occupy a relatively small area of the river.

The proposed lease does not alienate the State's fee simple interest or permanently impair public rights. The lease is limited to a 10-year term, does not grant the lessee exclusive rights to the lease premises, and reserves an easement to the public for Public Trust-consistent uses. Upon termination of the lease, the lessee may be required to remove the boat docks and appurtenant facilities from State land and restore the lease premises to their original condition.

The proposed lease requires the lessee to insure the lease premises and indemnify the State for any liability incurred as a result of the lessee's activities thereon. The lease also requires the payment of annual rent to compensate the State for the occupation of the public land involved.

CLIMATE CHANGE:

Climate change impacts, including sea level rise, more frequent and intense storm events, and increased flooding and erosion, affect both open coastal areas and inland waterways in California. The facilities are located on the Georgiana Slough, in a tidally influenced site vulnerable to flooding at current sea levels and at a higher risk of flood exposure given projected scenarios of sea level rise.

The California Ocean Protection Council updated the State of California Sea-Level Rise Guidance in 2018 to provide a synthesis of the best available science on sea level rise projections and rates. Commission staff evaluated the "high emissions," "medium-high risk aversion" scenario to apply a conservative approach based on both current emission trajectories and the lease location and structures. The San Francisco tide gauge was used for the projected sea level rise scenario for the region as listed in Table 1.

Year Projection (feet)			
2030	0.8		
2040	1.3		
2050	1.9		
2100	6.9		

Table 1.	Projected S	Sea Level Rise	e for San Francis	sco

Source: Table 13, <u>State of California Sea-Level Rise Guidance: 2018 Update</u> Note: Projections are with respect to a 1991 to 2009 baseline.

Sea level rise could increase Georgiana Slough's inundation levels within the lease area. In addition, as stated in the <u>Safeguarding California Plan: 2018 Update</u> (California Natural Resources Agency 2018), climate change is projected to increase the frequency and severity of natural disasters related to flooding, fire, drought, extreme heat, and storms (especially when coupled with sea level rise). In rivers and tidally influenced waterways, more frequent and powerful storms can result in increased flooding conditions and damage from storm-created debris as well as decreased bank stability and structure. Conversely, climate change induced droughts could decrease river levels and flow for extended periods of time. Climate change and sea level rise will further influence riverine areas by changing erosion and sedimentation rates. Flooding and storm flow, as well as runoff, will likely increase scour and decrease bank stability at a faster rate.

The combination of these projected conditions could increase the likelihood of damage and affect access to structures within the lease premises during the term of the lease. For example, the potential for more frequent and stronger storm events may expose the lease area structures to higher flood risks and cause facilities to be damaged or dislodged, presenting hazards to public safety as well as dangers for navigation within the channel. Conversely, prolonged drought conditions could lower water levels, exposing previously submerged structures to the elements and potentially leading to increased wear and tear on the pilings that support the dock and debris deflector. Lowered water levels could also reduce navigability of the channel, thereby increasing hazards and impacting the function and utility of the lease area structures.

The floating boat docks, personal watercraft floats, and gangway are adaptable to higher water levels allowing them to rise and fall with storms and droughts and increasing their resiliency to some climate change impacts, but they may require more frequent maintenance or replacement to ensure continued function during and after storm seasons and to avoid dislodgement of facilities. However, the debris diverter, pilings, and bank protection are fixed and therefore more vulnerable to sea level rise and more frequent flood events. These structures may need maintenance, due to increased flood exposure and more frequent storm events, to ensure they do not become dislodged or degraded and to reduce risks to public safety and navigation.

The bank is protected with riprap and is at risk of scouring, loss of backfill, slope failure, and accelerated deterioration from sea level rise, currents, floods, and increased precipitation. As sea levels rise, the bank protection will provide less defense against flood waters, increasing the vulnerability of the upland parcel. Maintaining a wide buffer between the bank and upland improvements will minimize potential impacts from flooding and erosion. The bank may also suffer increased erosion from sea level rise and storm flooding. In the future, if erosion of the bank protection requires modifications to the bank, Commission staff suggest the lessee consider nature-based solutions such as native vegetation to stabilize the sediment. Any future construction or activities on state land would require a separate authorization from the Commission.

Regular maintenance, as referenced in the lease, may reduce the likelihood of severe structural degradation or dislodgement. Pursuant to the proposed lease, the Applicant acknowledges that the lease premises and adjacent upland are located in an area that may be subject to the effects of climate change, including sea level rise.

CONCLUSION:

For all the reasons above, staff believes the issuance of this lease will not substantially impair the public rights to navigation and fishing or substantially interfere with Public Trust needs and values at this location, at this time, and for the term of the proposed lease; and is in the best interests of the State.

OTHER PERTINENT INFORMATION:

1. Approval or denial of an application is a discretionary action by the Commission. Each time the Commission approves or rejects a use of sovereign

land, it exercises legislatively delegated authority and responsibility as trustee of the State's Public Trust lands. If the Commission denies the application, the Applicant may be required to remove the improvements and restore the premises to their original condition. The lessee has no right to a new lease or to renewal of any previous lease.

- 2. This action is consistent with the "Leading Climate Activism" and "Meeting Evolving Public Trust Needs" Strategic focus Areas of the Commission's 2021-2025 Strategic Plan.
- 3. Staff recommends that the Commission find that this activity is exempt from the requirements of the California Environmental Quality Act (CEQA) as a categorically exempt project. The project is exempt under Class 1, Existing Facilities; California Code of Regulations, title 2, section 2905, subdivision (a)(2).

Authority: Public Resources Code section 21084 and California Code of Regulations, title 14, section 15061 and California Code of Regulations, title 2, section 2905.

RECOMMENDED ACTION:

It is recommended that the Commission:

CEQA FINDING:

Find that the activity is exempt from the requirements of CEQA pursuant to California Code of Regulations, title 14, section 15061 as a categorically exempt project, Class 1, Existing Facilities; California Code of Regulations, title 2, section 2905, subdivision (a)(2).

PUBLIC TRUST AND STATE'S BEST INTERESTS:

- Find that the existing and, for a limited period, continuing use of the existing covered boat dock, uncovered boat dock, three personal watercraft floats, debris diverter, and gangway, does not substantially interfere with Public Trust needs and values at this location and is consistent with the common law Public Trust Doctrine.
- 2. Find that the existing and, for a limited period, continuing use of the existing bank protection does not substantially interfere with Public Trust uses.
- 3. Find that issuing the proposed lease is in the best interests of the State.

AUTHORIZATION:

- Authorize acceptance of compensation from the Applicant in the amount of \$2,137 for the unauthorized occupation of State lands for the period prior to December 17, 2024.
- 2. Authorize issuance of a General Lease Recreational and Protective Structure Use to the Applicant beginning December 17, 2024, for a term of 10 years, for the use of an existing covered boat dock, uncovered boat dock, three personal watercraft floats, debris diverter, gangway, and bank protection; annual rent in the amount of \$1,716, with an annual Consumer Price Index adjustment; and liability insurance in an amount no less than \$1,000,000 per occurrence.